

Quill Cottage, Craven Road, Inkpen
Site Photographs for Western Area Planning Committee






















Approaching the site from the north west



Approaching the site from the south east



View of the existing dwelling from PROW INKP/16/1 - the lower extension element is not visible.



View from Craven Road, the very top of the 'original' bungalow is just visible, the extension is not.



View from PROW INKP/15/1, the roof of the original bungalow is visible



View approaching from the west along Craven Road, showing the full extent of the visible frontage